

- Construction Education
- Electricity, gas, steam and air-conditioning supply
- Financial and insurance activities
- Human health and social work activitie

- Transportation and storage
- Unattainable
- Water reserve
- Water supply, sewerage, waste management and remediation activities
 Wholesale and retail trade, repair of motor vehicles and motorcycles

Business names, economic activity and contact details were collected through primary data collection.

 Business contact details were verified directly from the business' website. Development Information and GIS

In the event that the name or economic activity of a business could not be identified during primary data collection and it does not have an active website or contact details available to confirm business details, it has been listed as unattainable.



1: 23 000

ATLANTIS INDUSTRIA

Suburbs

Land parcel

Open space Vacant building

Greenbelt





For more information on this industrial area contact:

Economic.Research@capetown.gov.za

Produced by Enterprise and Investment and Organisational, Policy and Planning Departments: Directorate of the Mayor



Atlantis Industria | 2017

Making progress possible. Together.



THIS MAP WAS COMPILED BY:

Tel: +27 21 487 2711

Fax: +27 21 487 2821

city.maps@capetown.gov.za

CITY MAPS



ATLANTIS INDUSTRIA

For more information contact: Economic.Research@capetown.gov.za



ATLANTIS INDUSTRIA AT A GLANCE

Atlantis Industria is an industrial node located approximately 40 km north of the central Cape Town business district. This industrial area is in the process of acquiring Special Economic Zone (SEZ) status and should this status be granted, business and trade laws within its boundaries may differ from the rest of the country with the aim of increasing trade, investment, job creation and effective administration

The specific focus of the Atlantis SEZ will be the attraction of jobcreating investment in green technology and renewable energy manufacturing. The City of Cape Town currently offers investment incentives in Atlantis ranging from expedited City-owned land disposal, bio-diversity offsets and development application fast tracking to development charge reductions and application fee waivers. Investors in Atlantis are further assisted by a dedicated Investment Facilitation Office. These measures will complement the suite of incentives that could be offered in an SEZ and are intended to further strengthen the business case for green tech companies basing themselves in Atlantis.

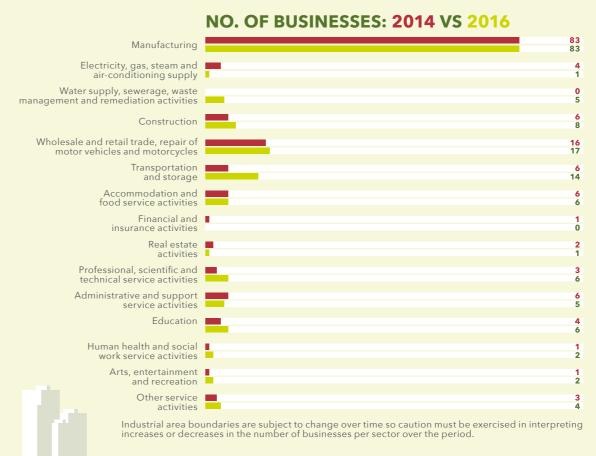
Atlantis Industria is geographically spread across 188 land parcels. There are 14 major divisions of economic activity that are spread across the geography of Atlantis Industria, with the Manufacturing sector occupying 88 land parcels, amounting to 40% of the total land parcels.

Seventy-two (72%) of the land parcels host approximately 160 by buildings that do not host businesses - indicating room for extensive growth in Atlantis Industria.

160 BUSINESSES



TREND IN ECONOMIC ACTIVITY BETWEEN 2014 AND 2016



Electricity, gas, steam and air-conditioning supply

DECREASED

INCREASED BY 5

Water supply, sewerage, waste management and remediation activities

INCREASED BY 3

Professional, scientific and technical service activities

INCREASED BY 8

Transportation and storage

ECONOMIC ACTIVITY OF BUSINESSES



Number of manufacturing businesses per division Basic metals Chemicals and chemical products Electrical equipment Fabricated metal products, except machinery and equipment Food products Furniture Leather and related products Machinery and equipment not classified elsewhere Motor vehicles, trailers and semi-trailers Other manufacturing Other non-metallic mineral products Other transport equipment 2 Paper and paper products Repair and installation of machinery and equipment Rubber and plastic products 9 Textile Wearing apparel Wood and product of wood and cork, except furniture; manufacture of articles of straw and plaiting materials

PROPERTIES AVAILABLE

VACANT LAND PARCELS

VACANT BUILDINGS



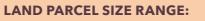
RANGE OF SQM LAND:


1 172 000 m² - 1 434 000 m²



RANGE OF SQM LAND*:

985 000 m² - 1 205 000 m²





LAND PARCEL SIZE RANGE:



*sam of land parcel on which the business sits

*Arts, entertainment and recreation; Education; Electricity, gas, steam and air-conditioning supply; Financial and insurance activities; Human health and social work activities; Information and communication; Other service activities; Public administration and defence, compulsory social security service activities; Real estate activities